

Mark James LLM, DPA, DCA Prif Weithredwr, *Chief Executive,* Neuadd y Sir, Caerfyrddin. SA31 1JP *County Hall, Carmarthen. SA31 1JP*

Annwyl Gynghorydd,

PWYLLGOR CYNLLUNIO - DYDD IAU, 4YDD EBRILL, 2019

Gweler yn amgaeedig, yr atodiadau a cynlluniau ar gyfer y cyfarfod uchod.

Rhif ar yr Eitem Agenda

- a) <u>E/37577 PRESWYLFA YN LLE'R UN BRESENNOL AC ADEILADU PRESWYLFA</u> <u>AR WAHÂN AC IDDI DDAU LAWR Â 3 YSTAFELL WELY YN LLETTYLICKY,</u> <u>CRUG-Y-BAR, LLANWRDA, SA19 8SL.</u> (Tudalennau 3 - 20)
- 4. <u>RHANBARTH Y DWYRAIN PENDERFYNU AR GEISIADAU CYNLLUNIO</u> (Tudalennau 21 - 50)
- 5. <u>RHANBARTH Y DE PENDERFYNU AR GEISIADAU CYNLLUNIO</u> (Tudalennau 51 76)
- 6. RHANBARTH Y GORLLEWIN PENDERFYNU AR GEISIADAU CYNLLUNIO (Tudalennau 77 - 96)

Yn gywir,

Mark James DYB

Prif Weithredwr

Amg.



Mae'r dudalen hon yn wag yn fwriadol



PLANNING COMMITTEE

04 EBRILL 2019

04 APRIL 2019

RHANBARTH Y DWYRAIN


AREA EAST



CEISIADAU YR ARGYMHELLIR EU BOD YN CAEL EU GWRTHOD

APPLICATIONS RECOMMENDED FOR REFUSAL



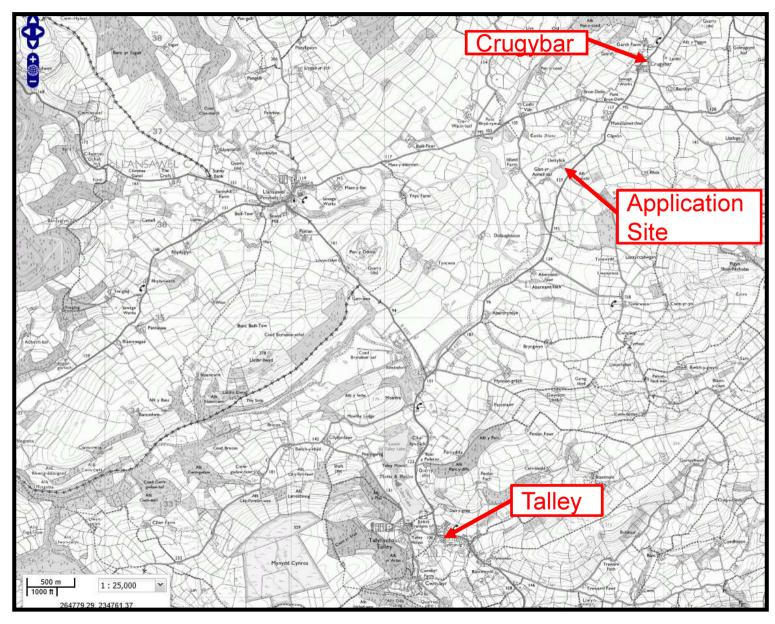


E/37577

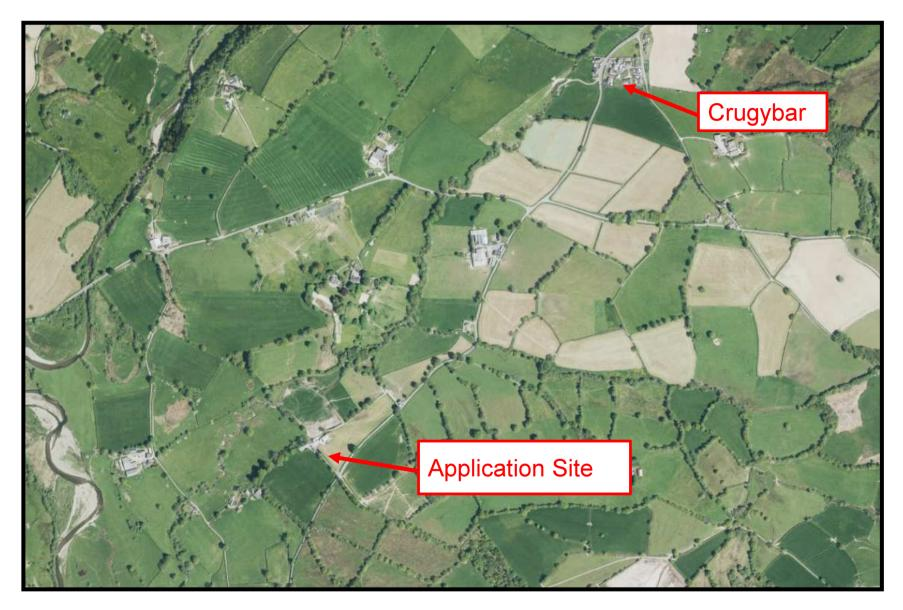




Location Plan







Tudalen 7




Aerial Photo



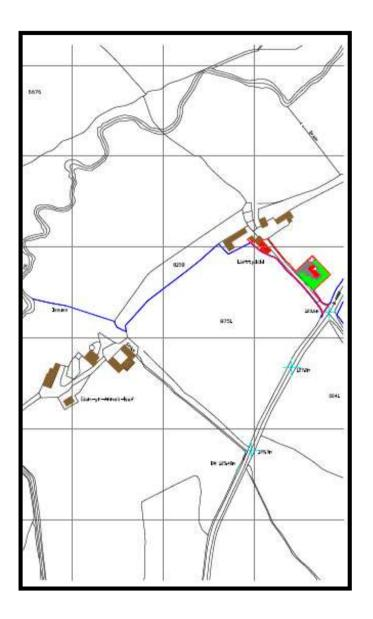


Aerial Photo



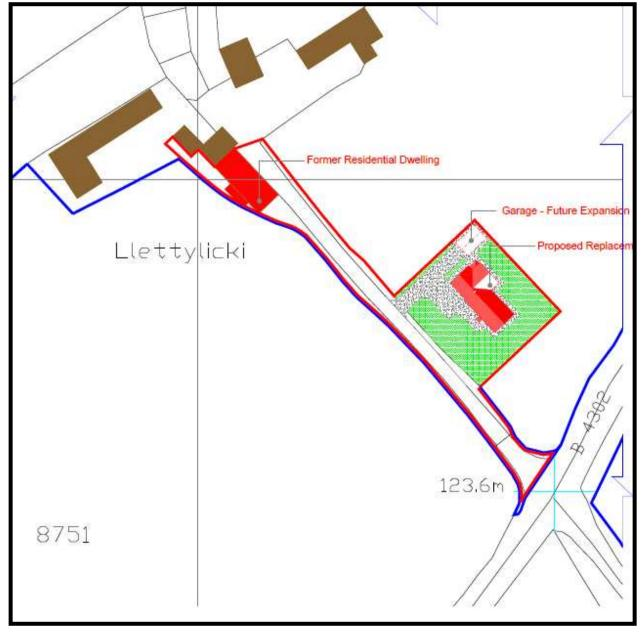
Tudalen 10

Location Plan



E/37577

Site Plan



Tudalen 11

E/37577 Elevation and Layout plans



























E/37577



Mae'r dudalen hon yn wag yn fwriadol

Eitem Rhif 4

ADRODDIAD PENNAETH CYNLLUNIO, CYFARWYDDIAETH YR AMGYLCHEDD

REPORT OF THE HEAD OF PLANNING, DIRECTORATE OF ENVIRONMENT

AR GYFER PWYLLGOR CYNLLUNIO CYNGOR SIR CAERFYRDDIN


TO CARMARTHENSHIRE COUNTY COUNCIL'S PLANNING COMMITTEE

> AR 04 EBRILL 2019 ON 04 APRIL 2019

I'W BENDERFYNU FOR DECISION

ATODIAD ADDENDUM









ADDENDUM – Area East

Application Number	E/37177
Proposal & Location	PROPOSED NEW SELF-CATERING AND B&B TOURISM ACCOMMODATION WITH MANAGERS ACCOMMODATION AND SPA, FACILITATED THROUGH FOUR RESIDENTIAL UNITS AND THE TEMPORARY SITING OF A RESIDENTIAL CARAVAN AT BRECON VIEW ECO VILLAGE, LAND TO NORTH OF DINEFWR ROAD, GARNANT, AMMANFORD

DETAILS:

Head of Transport – Recommends the imposition of the following conditions:

- 1. The parking spaces and layout shown on the plans herewith approved shall be provided prior to any use of the development herewith approved. Thereafter, they shall be retained, unobstructed, for the purpose of parking only. In particular, no part of the parking or turning facilities is to be obstructed by non-motorised vehicles.
- 2. The access, visibility splays and turning area required, shall be wholly provided prior to any part of the development being brought into use, and thereafter shall be retained unobstructed in perpetuity. In particular, no part of the access, visibility splays, or turning area, is to be obstructed by non-motorised vehicles.
- 3. There shall at no time be any growth or obstruction to visibility over 0.6 metres above the adjacent carriageway crown, over the site's whole internal private road frontage within 4.0 metres of the near edge of the carriageway.
- 4. All surface water from the development herewith approved shall be trapped and disposed of so as to ensure that it does not flow on to any part of the public highway.
- 5. No surface water from the development herewith approved shall be disposed of, or connected into, existing highway surface water drains.
- 6. Prior to occupation of any part of the development herewith approved, a 1.8 metre wide footway shall be provided from the south-west corner of the site to the north-western most car parking space labelled no.1. This work shall be completed to the written approval of the Local Planning Authority and to the specification of the Local Highway Authority.
- 7. No development shall commence until details of pedestrian refuge areas from the north-western most car parking space labelled no.1 to Dynevor Road has been submitted to and approved in writing. No part of the development hereby approved is to be occupied until the refuge areas have been constructed.
- 8. No development shall commence until a detailed Travel Plan, setting out ways of reducing car usage and increasing walking and cycling to and from the development, has been submitted to and agreed in writing by the Local Planning Authority. The

Tudalen 22

detailed Travel Plan shall be implemented in accordance with the approved details at a timescale to be approved in writing by the Local Planning Authority.

9. No development shall take place until a detailed Construction Traffic Management Plan is submitted for the written approval of the Local Planning Authority and thereafter shall be implemented in full and as agreed.

The Applicant and Agent have agreed that a contribution is to be made towards affordable dwellings. A legal agreement in the form of a Unilateral Undertaking has been submitted to agree to this on the basis that the dwellings contribute £41.98 per square metre of internal floor space.

Similarly, a request for amended plans showing a pedestrian footway on the edge of the carriageway for the full extent of the site which explains the 4.0 metre set back in condition 3 above (2.0 metre for the car, plus another 2.0 metres for the pavement), as per the Highways request has also not been received.

Land Drainage – The formal details requested by the Land Drainage team have been submitted and have been found to be acceptable. As such, there are no objections or concerns raised by the Land Drainage team.

Ecology – No further details have been received, in particular with regard to the trees. The Agent advises that the original information regarding ecology is still applicable and that no trees will be harmed as a result of the development.

Public Protection – No final comments have been received regarding the issue of Air Quality following the information that log burners are to be used.

Mae'r dudalen hon yn wag yn fwriadol

Y PWYLLGOR CYNLLUNIO

PLANNING COMMITTEE

4 EBRILL 2019

04 APRIL 2019

RHANBARTH Y DWYRAIN AREA EAST



CEISIADAU YR ARGYMHELLIR EU BOD YN CAEL EU CYMERADWYO

APPLICATIONS RECOMMENDED FOR APPROVAL





E/37177



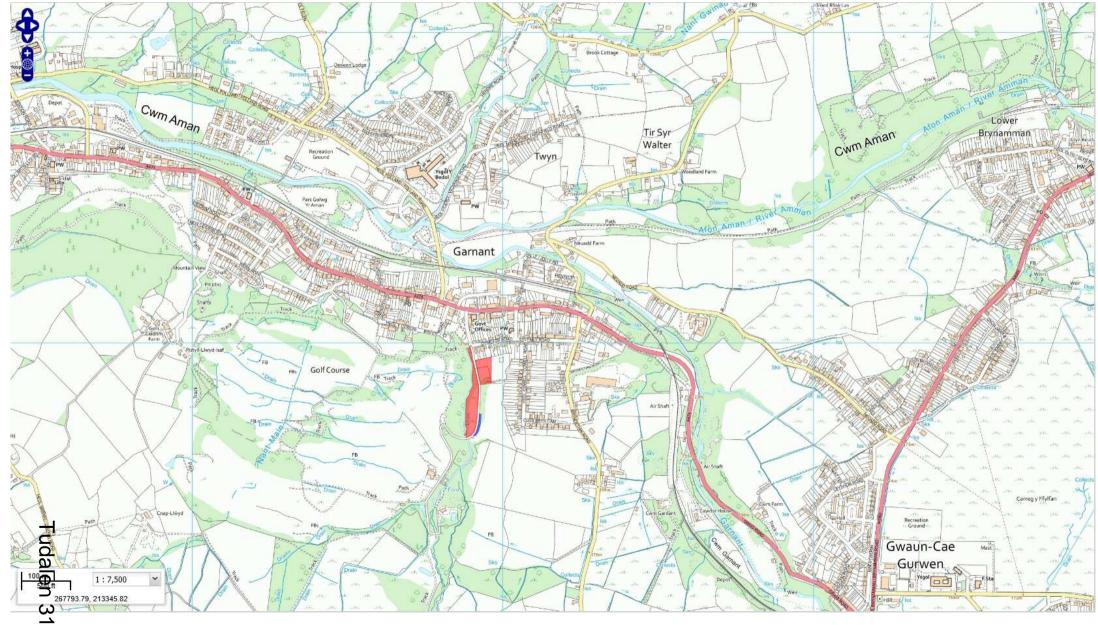




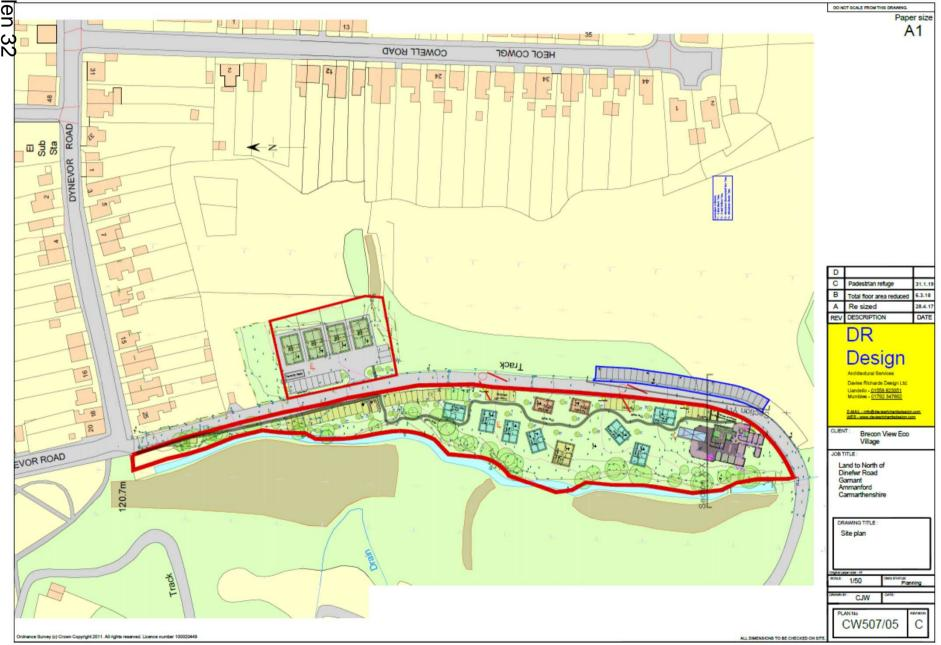









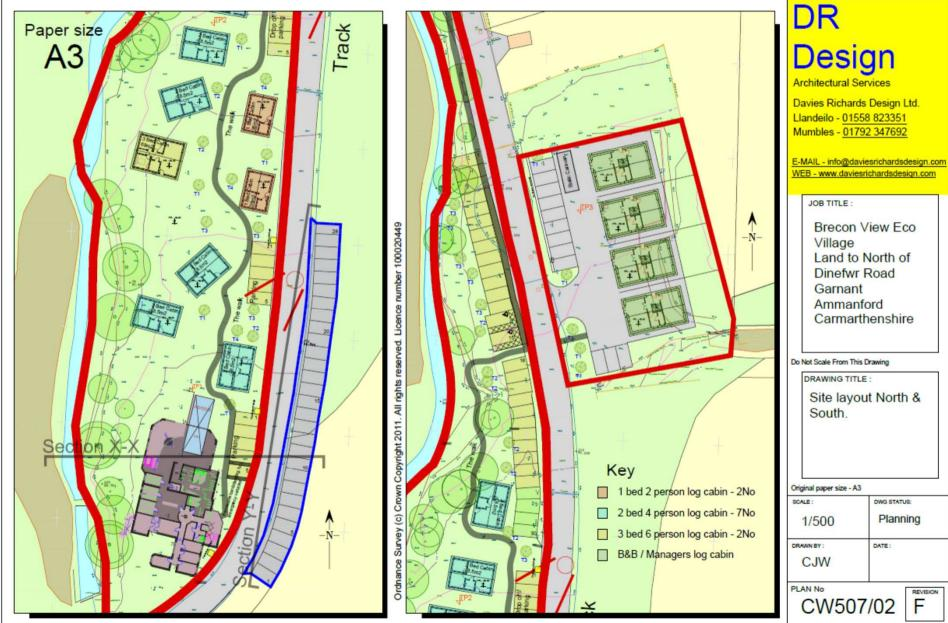


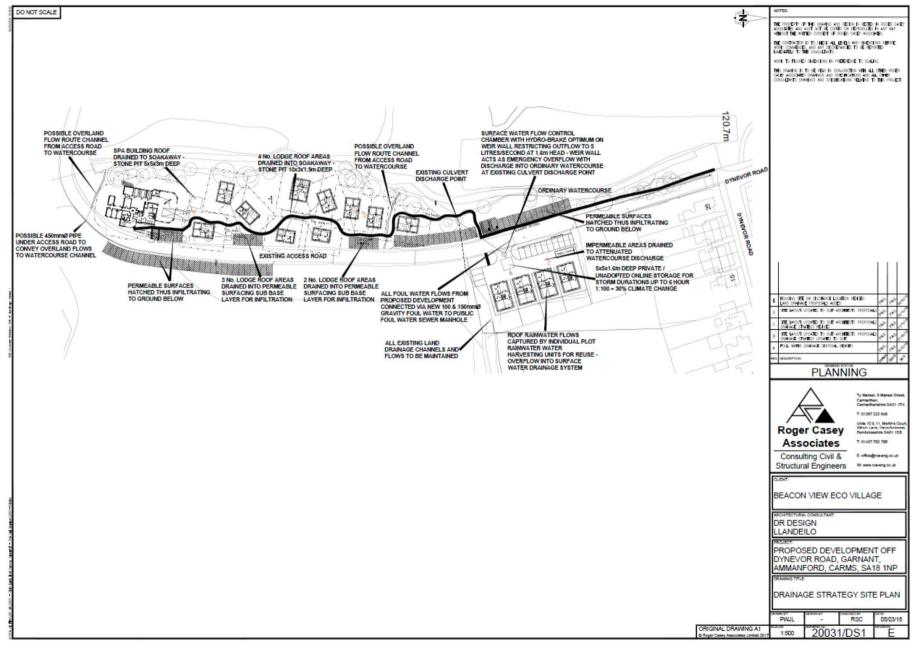




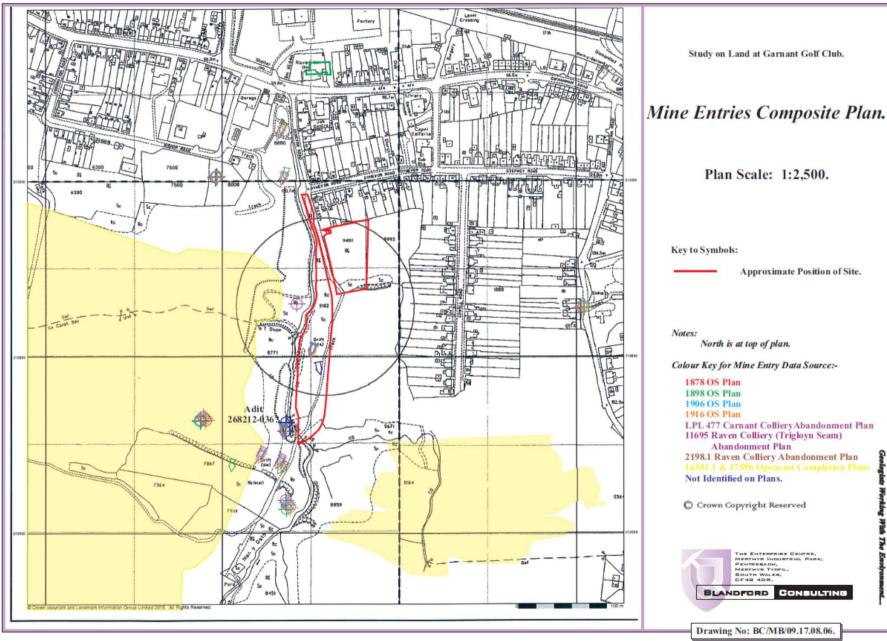
Tudalen 33



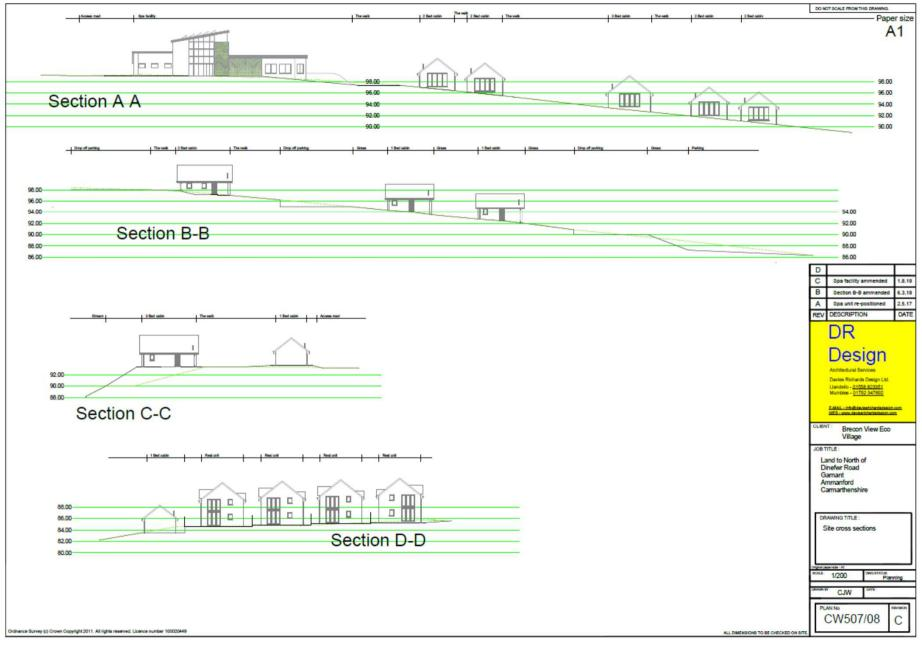








37177



37-177 37-177

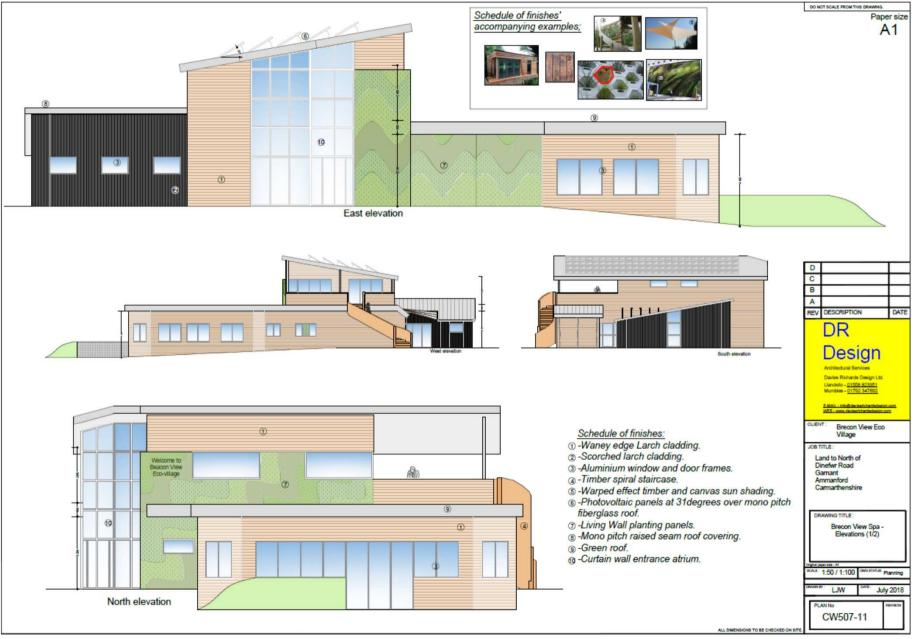


Ordnance Burvey (c) Crown Copyright 2011. All rights reserved. Licence number 100020449

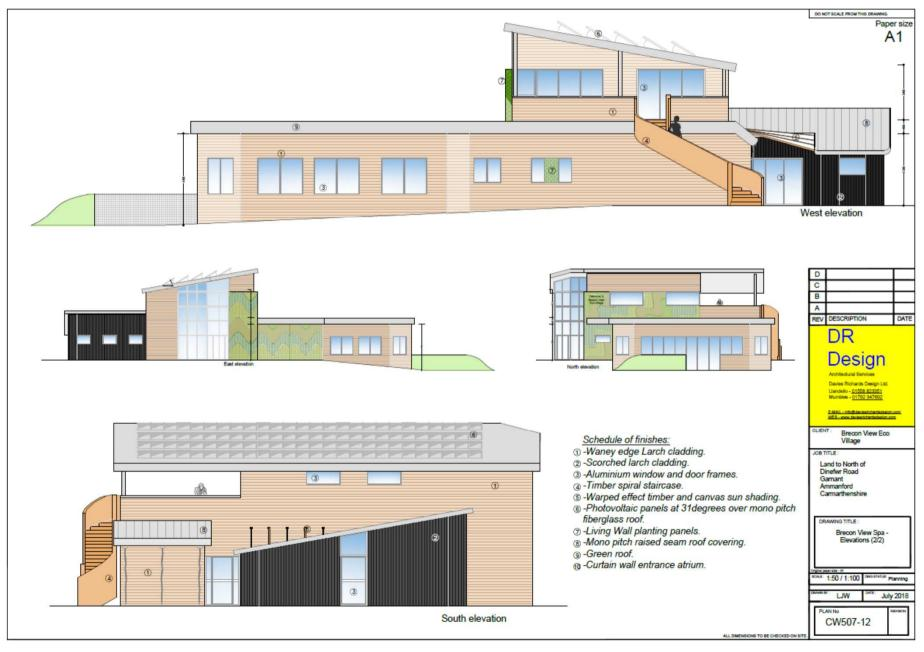
37177







37177























Eitem Rhif 5

ADRODDIAD PENNAETH CYNLLUNIO, CYFARWYDDIAETH YR AMGYLCHEDD

REPORT OF THE HEAD OF PLANNING, DIRECTORATE OF ENVIRONMENT

AR GYFER PWYLLGOR CYNLLUNIO CYNGOR SIR CAERFYRDDIN/

TO CARMARTHENSHIRE COUNTY COUNCIL'S PLANNING COMMITTEE

> AR 04 EBRILL 2019 ON 04 APRIL 2019

> I'W BENDERFYNU/ FOR DECISION

ATODIAD ADDENDUM Ardal De/ Area South





ADDENDUM – Area South

Application Number	S/34180					
Proposal & Location	(RETRO	NEW CUBICLE HOUSING FOR YOUNG STOCK (RETROSPECTIVE) AT CWMBEREM FARM, PONTYBEREM, LLANELLI, SA15 5BP				

DETAILS:

CONSULTATIONS

Head of Transport – Has been asked to comment on the highway issues raised and states that there are no observations on the basis of the number of cattle not intensifying. In respect of the allegation that the road is unacceptably muddy, it was previously reported that there have been no recent substantiated complaints received that required action and that remains the case now.



PLANNING COMMITTEE

04 EBRILL 2019

04 APRIL 2019

RHANBARTH Y DE

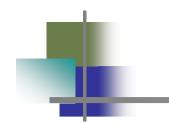
AREA SOUTH



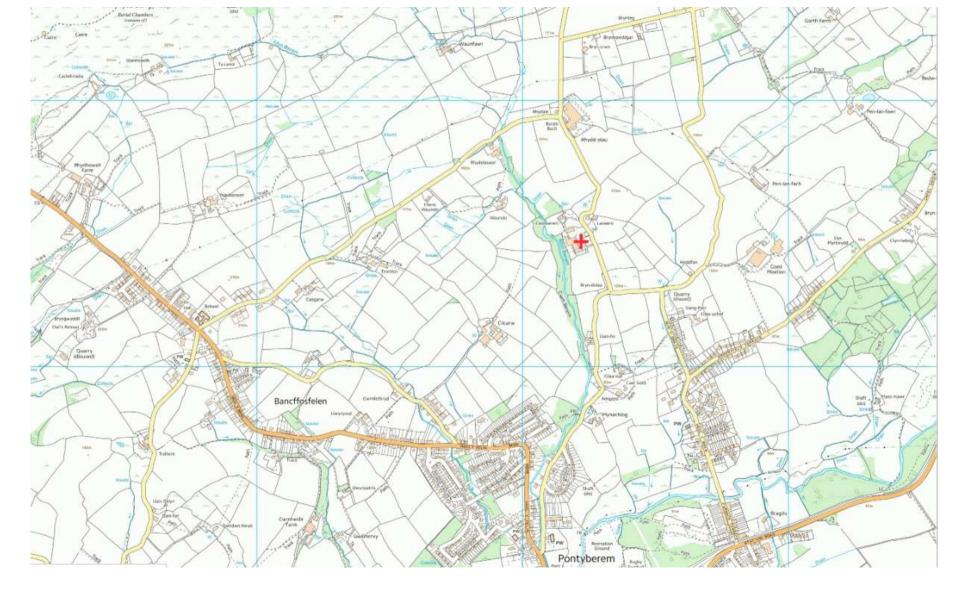
CEISIADAU YR ARGYMHELLIR EU BOD YN CAEL EU CYMERADWYO

APPLICATIONS RECOMMENDED FOR APPROVAL







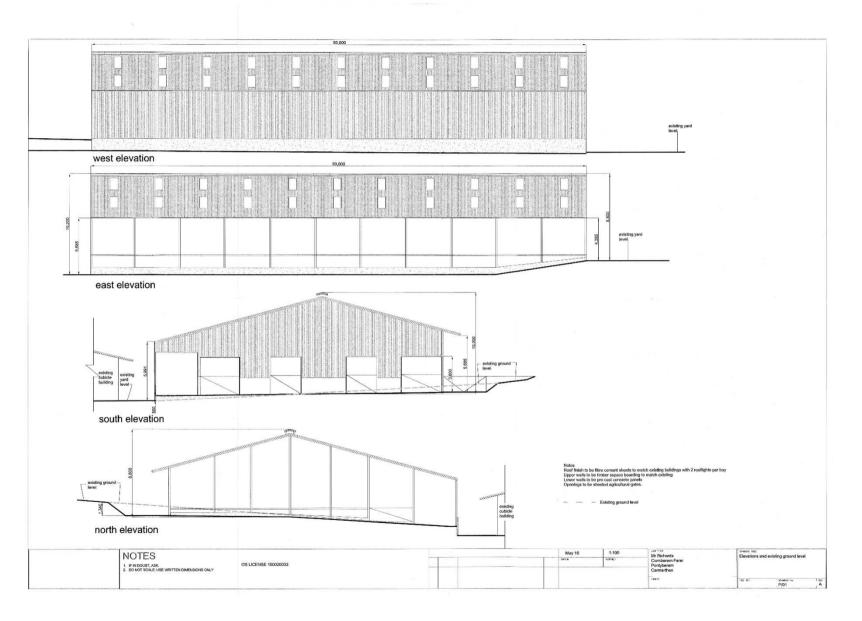


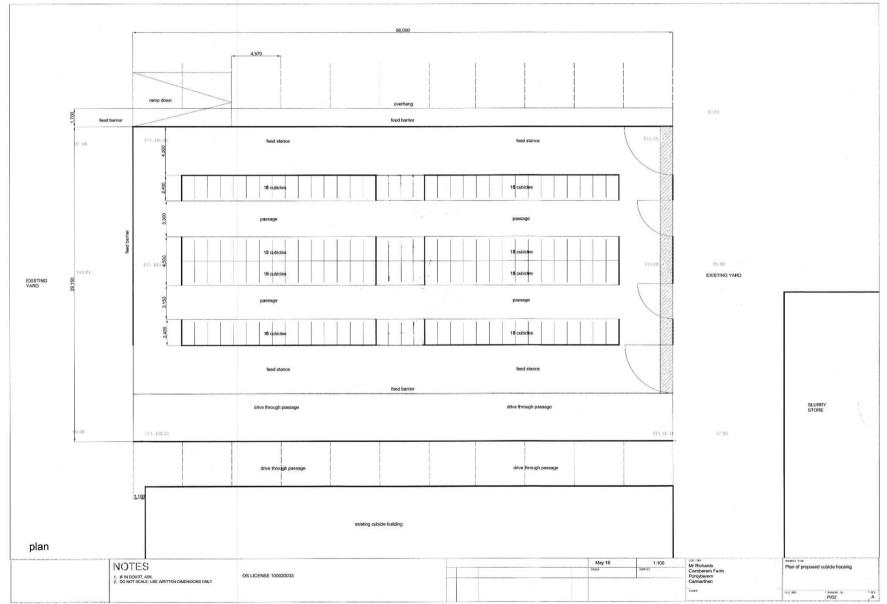














Approved (S/32710)



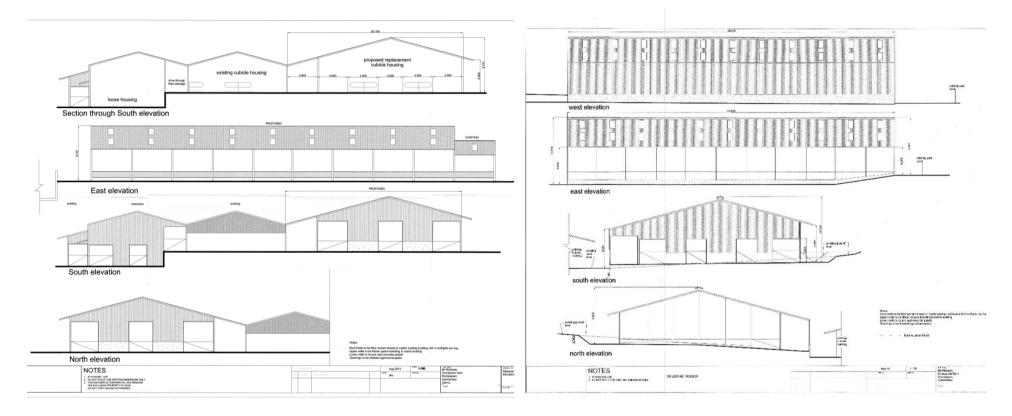
As Built (S/34180)





Approved (S/32710)

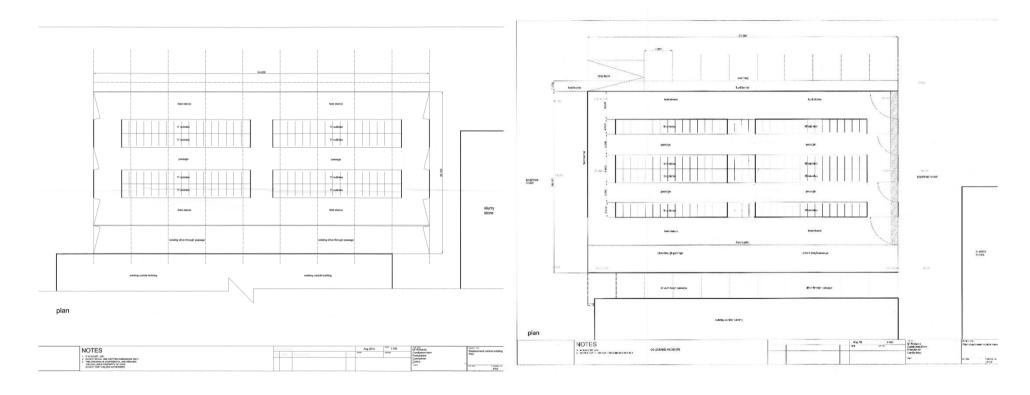
As Built (S/34180)





Approved (S/32710)

As Built (S/34180)










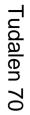























S/34180







PLANNING COMMITTEE

04 EBRILL 2019

04 APRIL 2019

RHANBARTH Y GORLLEWIN


AREA WEST



CEISIADAU YR ARGYMHELLIR EU BOD YN CAEL EU CYMERADWYO

APPLICATIONS RECOMMENDED FOR APPROVAL







S lines 11 四日 Bry Glan-Morlais uchaf Car IRB Sta Ferryside 39 Cilveith Cwmbycha Cilfeith Pont Rhyd-y-× vnydd-uc Fact Camila Treform Bryn Eryl STASHMAR Cil-feinhy-isal Manor Farm Pantant-glas Liwyn Y. Barcud liwydrew Fach Parcewyn Fawr Tir-bâch Plair Wenallt Cwm-ffynnonau Broadlay Tyrpy eenfield Dan Pont Pen-hill-fach Liwryn-y-bars FB Kings King Glantaf Bungalow 09 Cumuli 189 192 Wood Alls Farm Alt-Cupede Broadway Penchill 20 140 ng Hill H36 Mae Gwehl Enc Cwm Farm AE Parcybigyn Penlan Uchafo Pen-y-lan 32 Sewage Nimpwll Pengay Farm 138 Alle y Fran Longlands 122 had 159. Mynyddygarre Pen-han-tsal Old Llansaint 116 Trosoly B Rogerta Alls Com-Janslad Blossom 10 Outern' mille Broudford St Ishmael's Scar Atar Lan-le-Tanylan ak-a Kaddy Bry Llangadog Tarylan Isaf NTE nt Scar Carmarthen Bay Holiday Centre 27 Colémar Puilbing (remains of) Penalis Continent 07

